Appendix G Air Quality Monitoring Results

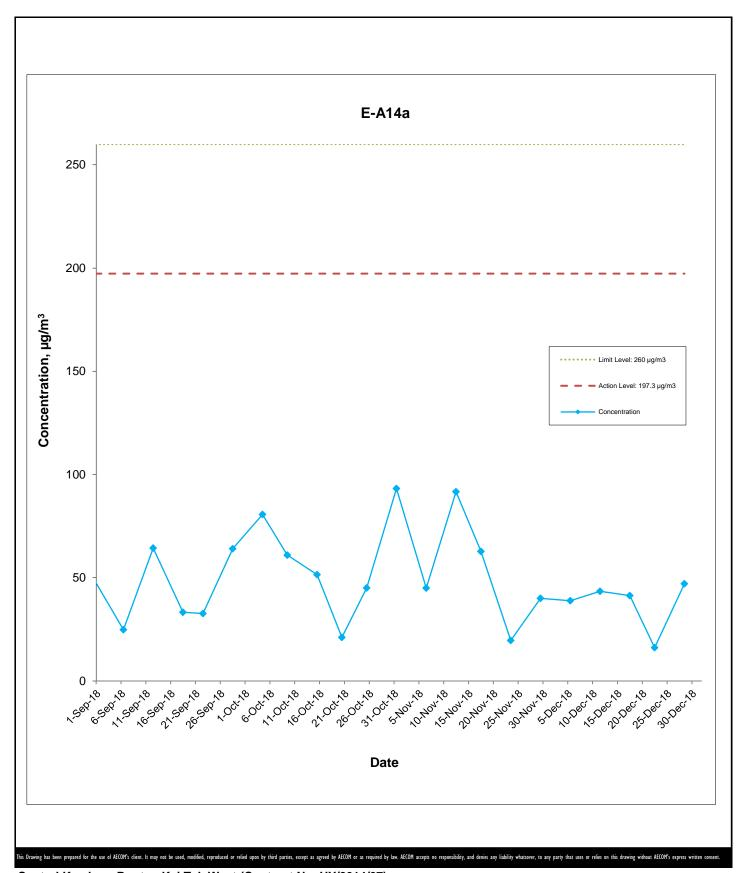
24-hour TSP Monitoring Results at Station E-A14a (Block B, Merit Industrial Centre)

| | Weather | Air | Atmospheric | Flow F | Rate (m³/min.) | Av. flow | Total vol. | Filter W | eight (g) | Particulate | Elaps | e Time | Sampling | Conc. |
|-----------|-----------|------------|----------------|---------|----------------|----------|-------------------|----------|-----------|-------------|---------|---------|------------|---------|
| Date | Condition | Temp. (°C) | Pressure (hPa) | Initial | Final | (m³/min) | (m ³) | Initial | Final | weight(g) | Initial | Final | Time(hrs.) | (µg/m³) |
| 5-Dec-18 | Sunny | 23.6 | 1015.5 | 1.31 | 1.31 | 1.31 | 1892.2 | 2.6846 | 2.7581 | 0.0735 | 7361.32 | 7385.32 | 24.00 | 38.8 |
| 11-Dec-18 | Sunny | 18.0 | 1020.3 | 1.31 | 1.31 | 1.31 | 1892.2 | 2.6739 | 2.7561 | 0.0822 | 7385.32 | 7409.32 | 24.00 | 43.4 |
| 17-Dec-18 | Fine | 18.0 | 1022.2 | 1.31 | 1.31 | 1.31 | 1892.2 | 2.6607 | 2.7389 | 0.0782 | 7409.32 | 7433.32 | 24.00 | 41.3 |
| 22-Dec-18 | Sunny | 22.2 | 1017.0 | 1.31 | 1.31 | 1.31 | 1892.2 | 2.6673 | 2.6978 | 0.0305 | 7434.32 | 7458.32 | 24.00 | 16.1 |
| 28-Dec-18 | Sunny | 18.1 | 1021.6 | 1.31 | 1.31 | 1.31 | 1892.2 | 2.6753 | 2.7644 | 0.0891 | 7458.32 | 7482.32 | 24.00 | 47.1 |
| | | | | | | | | | | | | | Average | 37.4 |
| | | | | | | | | | | | | | Minimum | 16.1 |
| | | | | | | | | | | | | | Maximum | 47.1 |

Appendix G Air Quality Monitoring Results

1-hour TSP Monitoring Results at Station E-A14a (Block B, Merit Industrial Centre)

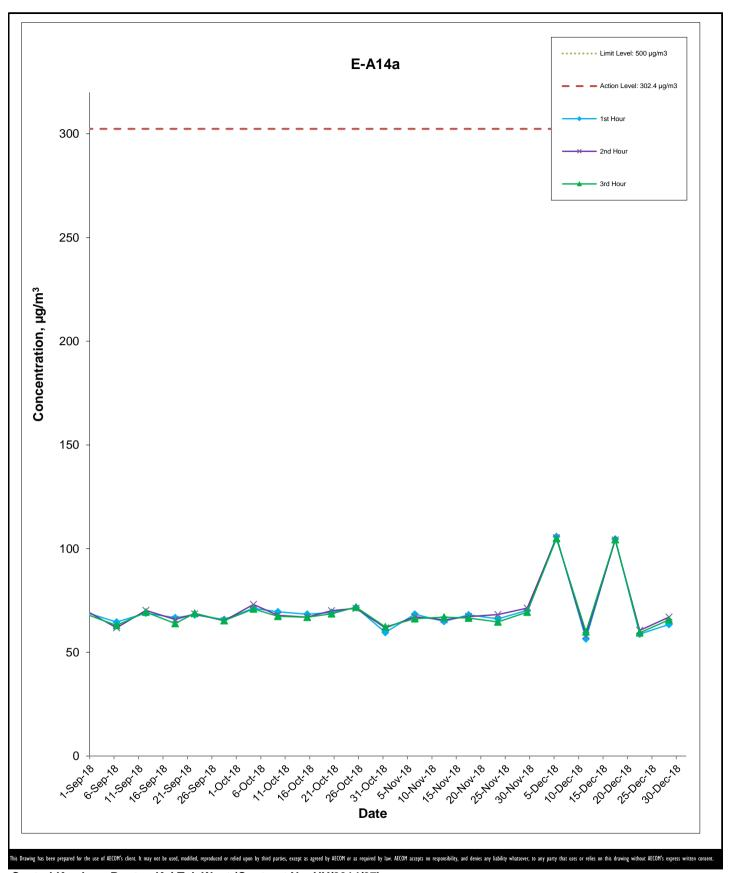
| | Start | | 1st Hour | 2nd Hour | 3rd Hour |
|-----------|---------|-----------|----------|----------|----------------------|
| | Time | Weather | Conc. | Conc. | Conc. |
| Date | (hh:mm) | Condition | (µg/m³) | (µg/m³) | (µg/m ³) |
| 5-Dec-18 | 13:40 | Sunny | 105.8 | 105.2 | 104.9 |
| 11-Dec-18 | 10:00 | Sunny | 56.5 | 58.2 | 59.9 |
| 17-Dec-18 | 10:15 | Sunny | 104.6 | 104.1 | 104.4 |
| 22-Dec-18 | 10:15 | Sunny | 58.8 | 60.6 | 59.4 |
| 28-Dec-18 | 10:30 | Fine | 63.4 | 67.0 | 65.7 |
| | | | | Average | 78.6 |
| | | | | Min | 56.5 |
| | | | | Max | 105.8 |



Central Kowloon Route - Kai Tak West (Contract No. HY/2014/07)



Date: January 2019 Appendix G

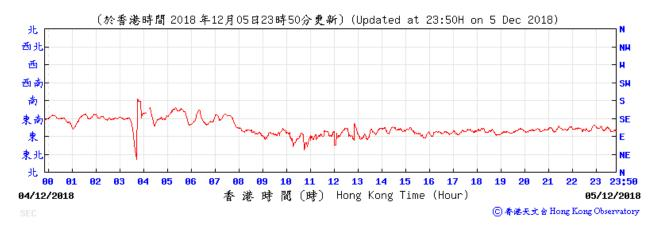


Central Kowloon Route - Kai Tak West (Contract No. HY/2014/07)



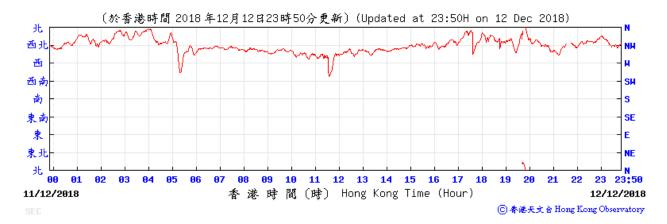
Date: January 2019 Appendix G

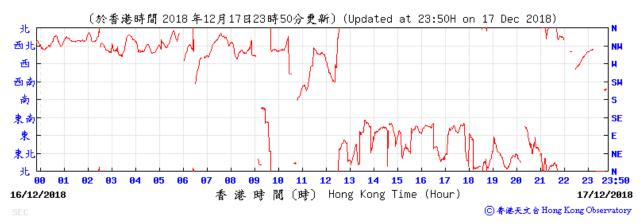
Data of Wind Direction Extracted from Kai Tak Wind Station of the Hong Kong Observatory



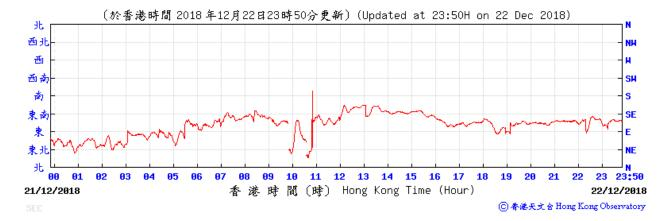


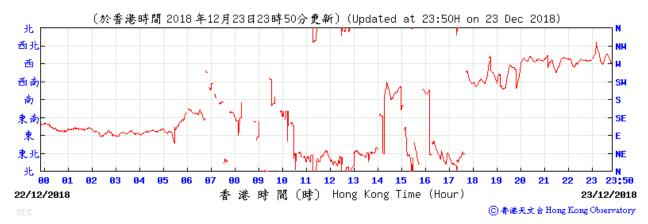


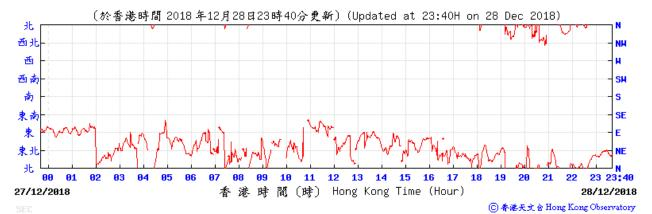


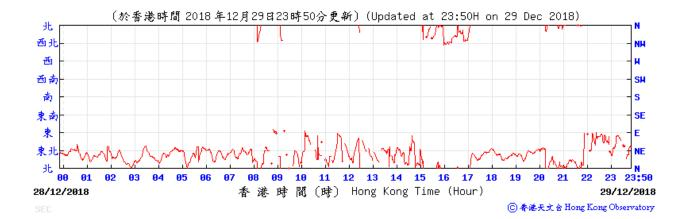












Data of Wind Speed Extracted from Kai Tak Wind Station of the Hong Kong Observatory

